Navigational warnings are also broadcast on international NAVTEX.

NITON (E) (Effective from 17 September 2002)

Time UTC(GMT)	Weather Bulletins	Extended Outlook	Navigational Warnings	
00.40 04.40 08.40 12.40 16.40 20.40	•			

PORTPATRICK (O)

Time UTC(GMT)	Weather Bulletins	Extended Outlook	Navigational Warnings
0220			
0620			
1020			
1420			
1820			
2220			

CULLERCOATS (G)

Time	Weather	Extended	Navigational
UTC(GMT)	Bulletins	Outlook	Warnings
0100 0500 0900 1300 1700 2100	÷	•	

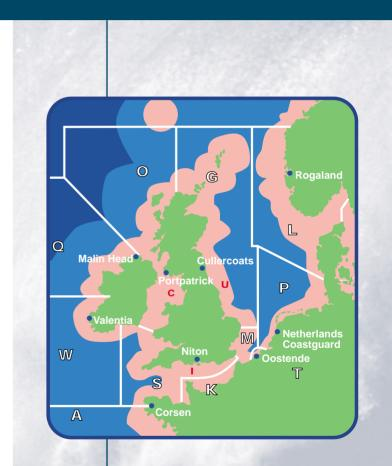
Her Majesty's Coastguard also broadcast weather forecasts and navigational warnings on VHF and MF radio.



Maritime & Coastguard Agency Bay 2/30, Spring Place 105 Commercial Road Southampton SO15 1EG Tel +44(0)23 8032 9100 Fax +44(0)23 8032 9298 www.mcga.gov.uk

Weather Forecasts

by NAVTEX





PORTPATRICK (0)



Gale Warning

THAMES

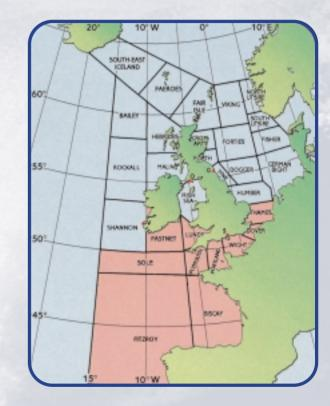
FINISTERRE

GALE NOW CEASED

GALE WARNING THURSDAY 21 OCTOBER 0300GMT

SOUTHWESTERLY GALE FORCE 8 EXPECTED SOON

NITON (E)



OBO8======== GALE WARNING TUESDAY OS SEPTEMBER JOGOMI HEBRIDES SOUTHEASTERLY GALE FORCE 8 IMMINENT WESTERLY GALE FORCE 8 IMMINENT SOUTHEASTERLY GALE FORCE 8 IMMINENT SOUTHEASTERLY GALE FORCE 8 IMMINENT SOUTHEAST ICELAND EASTERLY GALE FORCE 8 EXPECTED SOON

Extended outlook

Shipping Forecast

ISSUED BY THE MET.OFFICE AT 070600UTC

GALE WARNINGS: NIL

GENERAL SYNOPSIS

LOW 150 MILES SOUTHWEST OF ICELAND 998 MOVING SLOWLY SOUTH AND FILLING 1002 BY MIDNIGHT TONIGHT. NEW LOW **EXPECTED ROCKALL 995 BY SAME TIME**

24-HR FORECASTS

LUNDY FASTNET

WEST BACKING SOUTHWEST 3 OR 4 **INCREASING 6 OR 7 FOR A TIME.** OCCASIONAL RAIN. MODERATE WITH FOG PATCHES

IRISH SEA

WEST, BACKING SOUTH FOR A TIME, 4 **INCREASING 6 OR 7, OCCASIONAL RAIN.** GOOD BECOMING MODERATE OR POOR

MALIN

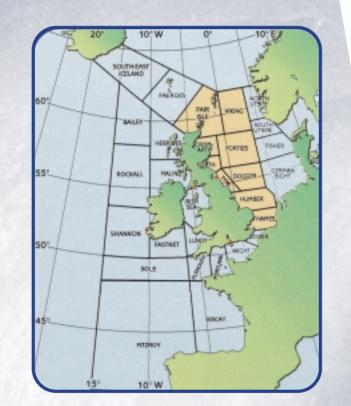
SOUTHWESTERLY BECOMING CYCLONIC 3 OR 4 INCREASING 5 OR 6. SHOWERS THEN RAIN. GOOD BECOMING MODERATE

FAIR ISLE

SOUTHWESTERLY BACKING SOUTHEASTERLY 3 **OR 4 INCREASING 5. SHOWERS.** MODERATE OR GOOD

OUTLOOK FOLLOWING 24 HOURS: STRONG WINDS IN ALL AREAS, MODERATING SOUTH OF 55N, BUT NORTHWESTERLY GALES IN BAILEY SOUTHEAST ICELAND MONDAY EVENING

CULLERCOATS (G)



EXTENDED OUTLOOK WEDNESDAY UNTIL SATURDAY ISSUED BY THE MET. OFFICE AT 082300UTC LOW BAILEY 997 MIDDAY WEDNESDAY SLOW MOVING AND LOOSING ITS IDENTITY DURING FRIDAY. ATLANTIC LOW MOVING NORTHEASTWARDS EXPECTED FITZROY 1012 LATE THURSDAY THEN BRITTANY BY FRIDAY AFTERNOON AFTER WHICH LOOSING ITS IDENTITY. HIGH PRESSURE CENTRED OVER SOUTHERN SWEDEN BY SATURDAY. WINDS MAINLY SOUTH OR SOUTHWEST MODERATE TO FRESH BUT DURING SATURDAY BACKING

NORTHEAST FRESH, SOUTH OF 56 NORTH.

Inshore Waters Forecast

NAVTEX is an international automated directprinting service, broadcast on 518 kHz, for the promulgation of navigational and meteorological warnings and urgent information to ships.

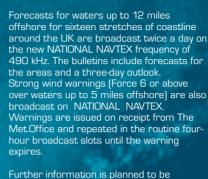
NAVTEX fulfills an integral role in GMDSS and is also a component part of the Worldwide Navigational Warning Service. It has been developed to provide a low-cost, simple means of receiving maritime safety information on board ships at sea in coastal waters.

Gale warnings and shipping forecasts issued by The Met.Office for the sea areas around the United Kingdom and Northern Ireland are broadcast from three sites - Cullercoats, Portpatrick and Niton. The bulletins provided are:

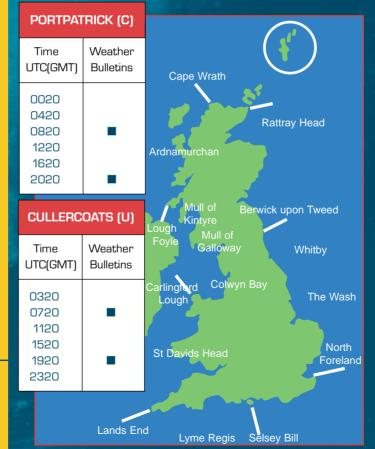
- Gale warnings broadcast on receipt from The Met.Office and repeated once during the next routine broadcast of the station.
- Shipping Forecast for areas within the service area of the transmitter broadcast twice a day. The bulletin comprises: list of areas for which gale warnings are in force, the general synopsis, 24-hour area forecasts, and an outlook for a further 24 hours signposting expected hazards (gales and/or extensive sea fog).
- An extended outlook daily signalling expected hazards (gales and/or extensive sea fog) for a further two or three days.

Inshore waters forecasts are also broadcast on the NATIONAL NAVTEX service.





broadcast on NATIONAL NAVTEX.



ISSUED BY THE MET OFFICE AT 0500 UTC ON SATURDAY 08 JULY 2002.

INSHORE WATERS FORECAST TO 12 MILES OFFSHORE FROM 0500 UTC TO 0500 UTC.

NORTH FORELAND TO SELSEY BILL. 24 HOUR FORECAST: SOUTHWEST 4 OR 5 LOCALLY 6 LATER DECREASING 2 OR 3 AND BECOMING VARIABLE. MISTY WITH RAIN FOR MUCH OF TIME. MODERATE OR POOR. SEA STATE: MODERATE DECAYING SLIGHTLY.

OUTLOOK FOR THE FOLLOWING 24 HOURS: VARIABLE 2 OR 3 SOON DECREASING SOUTHWEST 4 OR 5, PERHAPS LOCALLY 6 FOR A TIME. MIST AND RAIN CLEARING LATER TO SCATTERED SHOWERS. MODERATE OR POOR IMPROVING GOOD LOCALLY MODERATE. SEA STATE: SLIGHT BUILDING MODERATE.

OUTLOOK FOR ALL UK INSHORE WATERS FOR FOLLOWING 3 DAYS: MODERATE LOCALLY FRESH SOUTH TO SOUTHWEST CONTINUING THROUGH THE REST OF WEDNESDAY, INCREASING STRONG AROUND NORTHWEST SCOTLAND THROUGH THURSDAY, THEN BACKING SOUTH TO SOUTHWEST AND DECREASING LIGHT TO MODERATE THROUGH FRIDAY, PERHAPS BECOMING CYCLONIC IN THE SOUTHWEST LATER.